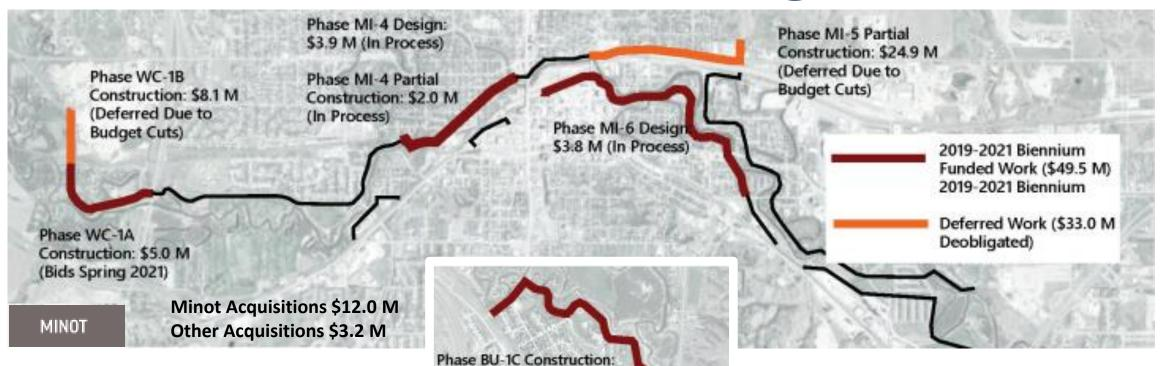


TESTIMONY TO HOUSE APPROPRIATIONS
EDUCATION AND ENVIRONMENT DIVISION
HOUSE BILL 1020
11 JANUARY 2021









Phase BU-1B

(In Process)

Construction: \$7.2 M

\$12.4 M (Bids Spring 2021)

BURLINGTON

19-21 Biennium Funding (Only State Cost Share Shown)

Original Appropriation: \$82.5 Million De-Obligated Funding: \$33.0 Million Current Budget: \$49.5 Million Original Work Plan (\$82.5 M State Funds)

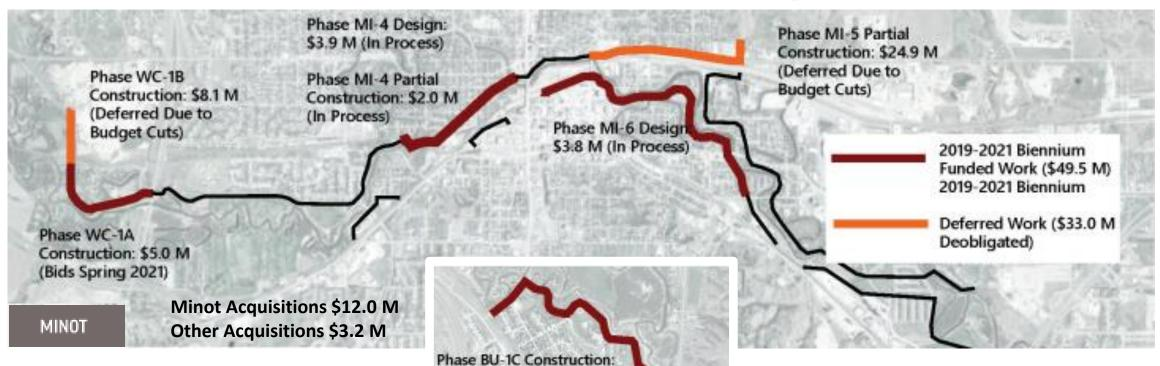
\$46.6 Million Within Minot

- \$11.95 Million Acquisitions
- \$34.65 Million Construction / Engineering

\$35.9 Million Outside of Minot

- \$3.225 Million Acquisitions
- \$32.675 Million Construction / Engineering





Phase BU-1B

(In Process)

Construction: \$7.2 M

\$12.4 M (Bids Spring 2021)

BURLINGTON

19-21 Biennium Funding (Only State Cost Share Shown)

Original Appropriation: \$82.5 Million De-Obligated Funding: \$33.0 Million Current Budget: \$49.5 Million <u>Current</u> Work Plan (\$49.5 M State Funds)

\$21.7 Million Within Minot

- \$11.95 Million Acquisitions
- \$9.75 Million Construction / Engineering

\$27.8 Million Outside of Minot

- \$3.225 Million Acquisitions
- \$24.575 Million Construction / Engineering



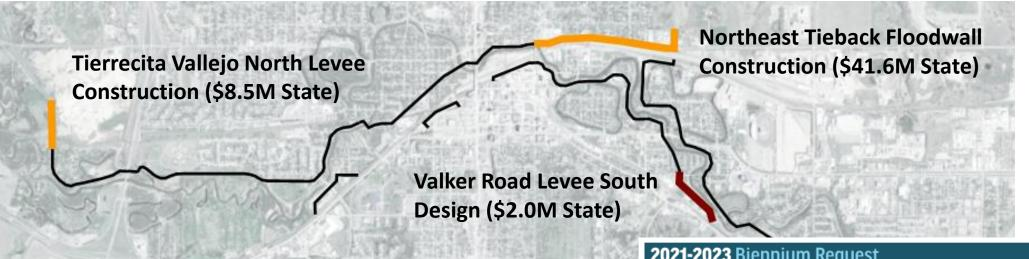
# 2021-2023 Biennium Request \$76.0 Million State Funds

l-2023 Biennium	Request		TOTAL ESTIMATED CO
PROPERTY	Minot		\$10M
ACQUISITIONS	Outside of Minot		\$4.7M
DESIGN & PERMITTING	Phase WC-2: Robinwood Levee		\$4M
	Phase MI-7: Valker Road South Levee		\$3M
	Phase RU-1: Rural Conveyance Improvements		\$1M
CONSTRUCTION	Phase MI-5: Northeast Tieback Floodwall		\$64M
	Phase WC-1B: Tierrecita Vallejo Levee North		\$13M
	Phase SA-1: Sawyer Bridge		\$4M
	Phase VE-1: Velva Bridge		\$4M
	Phase RC-1: Mouse River Park Bridge		\$4M
	Phase RU-1: Rural Conveyance Improvements		\$3M
		Total	\$114.7M
executive proposal includes \$76 million in State funds, which will be used to advance ditional acquisitions, design and construction of features as shown in this table.  State Funds Local Funds			\$76M
			\$38.7M





## 2021-2023 Biennium Request \$76.0 Million State Funds



2021-2023 Request for

2021-2023 Request for

Design

Construction

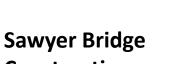
OZI-ZOZO DICIIIIUIII	Nequest		ESTIMATED COST
PROPERTY ACQUISITIONS	Minot		\$10M
	Outside of Minot		\$4.7M
DESIGN & PERMITTING	Phase WC-2: Robinwood Levee		\$4M
	Phase MI-7: Valker Road South Levee		\$3M
	Phase RU-1: Rural Conveyance Improvements		\$1M
CONSTRUCTION	Phase MI-5: Northeast Tieback Floodwall		\$64M
	Phase WC-1B: Tierrecita Vallejo Levee North		\$13M
	Phase SA-1: Sawyer Bridge		\$4M
	Phase VE-1: Velva Bridge		\$4M
	Phase RC-1: Mouse River Park Bridge		\$4M
	Phase RU-1: Rural Conveyance Improvements		\$3M
dditional acquisitions, design and construction of features as shown in this table.		\$114.7M	
		State Funds	\$76M
		Local Funds	\$38.7M



# 2021-2023 Biennium Request \$76.0 Million State Funds



Mouse River Park
Bridge Construction
(\$2.6M State)



Sawyer Bridge Construction (\$2.6M State)



Sawyer

Velva Bridge Construction \$2.6M State)



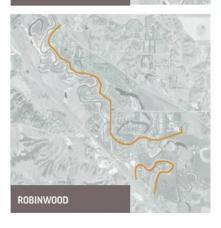
Construction



2021-2023 Biennium Request			TOTAL ESTIMATED COST
PROPERTY ACQUISITIONS	Minot		\$10M
	Outside of Minot		\$4.7M
DESIGN & PERMITTING	Phase WC-2: Robinwood Levee		\$4M
	Phase MI-7: Valker Road South Levee		\$3M
	Phase RU-1: Rural Conveyance Improvements		\$1M
CONSTRUCTION	Phase MI-5: Northeast Tieback Floodwall		\$64M
	Phase WC-1B: Tierrecita Vallejo Levee North		\$13M
	Phase SA-1: Sawyer Bridge		\$4M
	Phase VE-1: Velva Bridge		\$4M
	Phase RC-1: Mouse River Park Bridge		\$4M
	Phase RU-1: Rural Conveyance Improvements		\$3M
The executive proposal includes \$76 million in State funds, which will be used to advance additional acquisitions, design and construction of features as shown in this table.    Total			\$114.7M
			\$76M
			\$38.7M













#### MINOT SYSTEMS

#### MINOT WATER TREATMENT PLANT

Levee/Floodwall Construction Funded

#### MINOT MILESTONE 1

Levee/Floodwall Construction Funded

Levee/Floodwall Design Funded

Bridge Construction Funded

#### MINOT MILESTONE 2

■■■■Levee/Floodwall Design Funded

#### MINOT MILESTONE 3

Unfunded Levee/Floodwall



#### RURAL COMMUNITY SYSTEMS


#### **RURAL COMMUNITY SYSTEMS**

Rural Community Levee Construction Funded

Rural Community Levee Design Funded

Rural Community Bridge Construction Funded

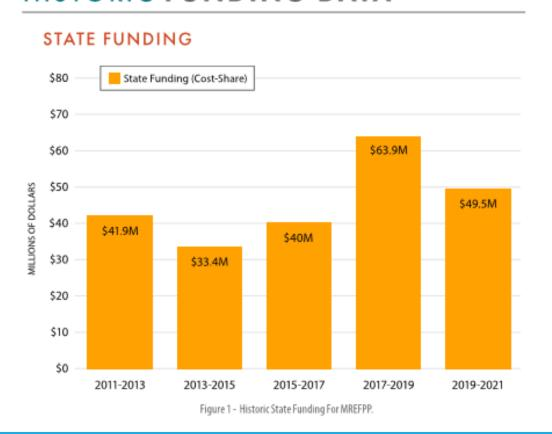
Rural Community Bridge Design Funded

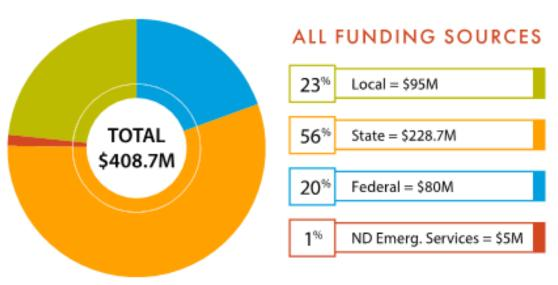




# Approved Funding to Date \$408.7 Million Total [\$228.7 Million State]

## HISTORIC FUNDING DATA

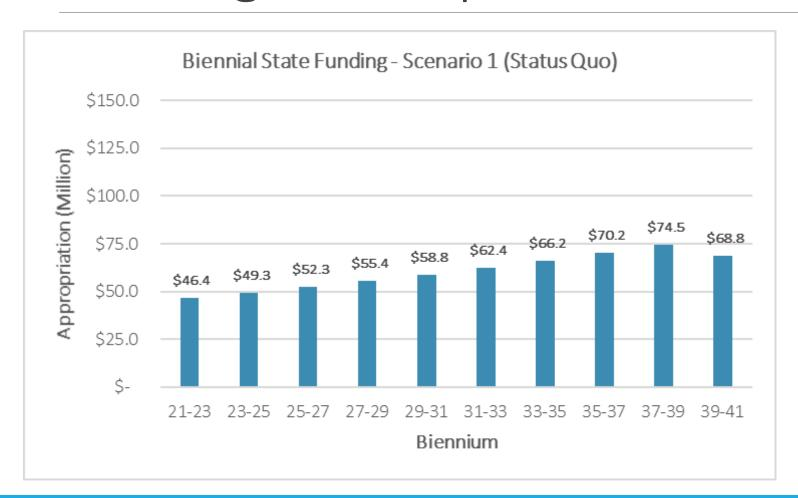




Source: ND State Water Commission 2021 Water Development Plan



# Funding to Complete (\$674 M - 2021 Dollars)



### **Scenario 1:**

Average of State Funding Per Biennium to Date, with a 3% Escalation Factor

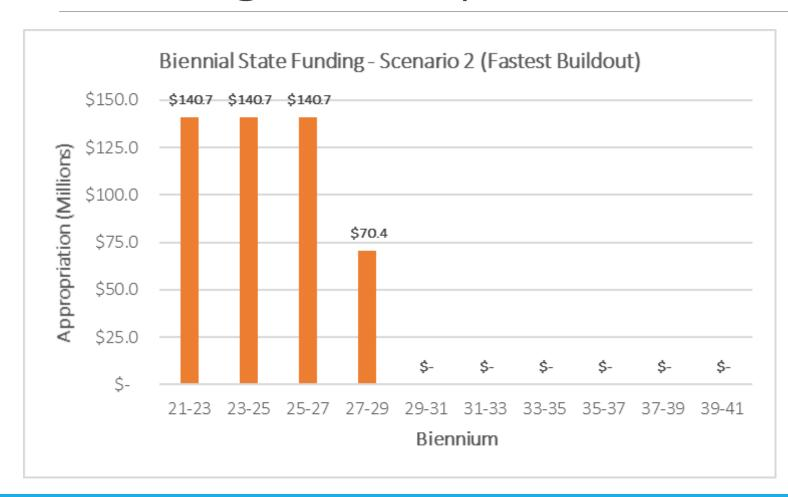
Total Cost to Complete: \$902 M (+\$228 M due to inflation)

State Share to Complete: \$604 M

Completion Date: 2041



## Funding to Complete (\$674 M - 2021 Dollars)



### Scenario 2:

Fastest Buildout (7 Years)

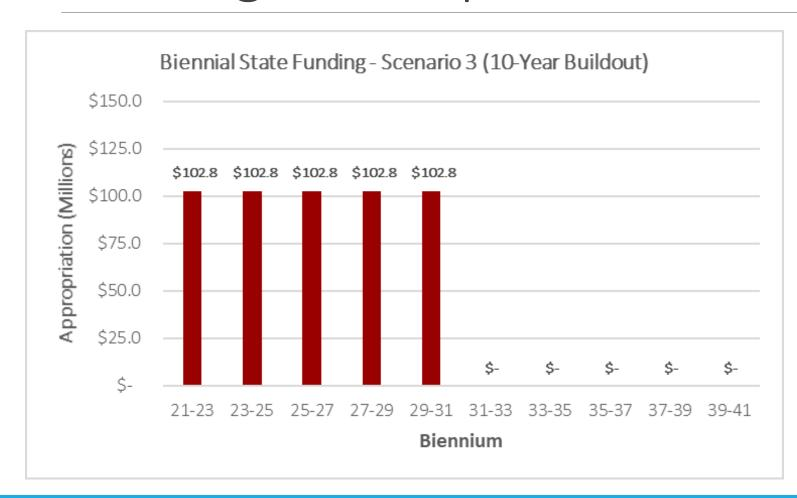
Total Cost to Complete: \$735 M (+\$61 M due to inflation)

State Share to Complete: \$493 M

Completion Date: 2028



## Funding to Complete (\$674 M - 2021 Dollars)



### **Scenario 3:**

10-Year Buildout

Total Cost to Complete: \$767 M (+\$93 M due to inflation)

State Share to Complete: \$514 M

Completion Date:

2031

On behalf of the residents of the Mouse River Basin...

Thank You.



Project information may be viewed or downloaded at: <a href="http://www.mouseriverplan.com">http://www.mouseriverplan.com</a>

Construction progress videos may be viewed at: <a href="https://www.youtube.com/channel/UCJEMcuR74qzNP">https://www.youtube.com/channel/UCJEMcuR74qzNP</a> Z83qzQhCTg





