ELECTRONIC POSTING

ENERGY AND NATURAL RESOURCE COMMITTEE





Game and Fish

E

ELECTRONIC POSTING

ENERGY AND NATURAL RESOURCE COMMITTEE

- Is it feasible to use technology to post land?
- Can a system be developed to provide landowners the ability to designate land as posted?
- Can landowners have the option to physically post, leave lands unposted or electronically post?
- Can tools be developed to assist hunters seeking access the ability to communicate with landowners or establish a point of contact?
- Do those that do not prefer to use available technologies, have options to identify electronically posted lands?



Game and Fish

ELECTRONIC POSTING STUDY

ENERGY AND NATURAL RESOURCE COMMITTEE

- The study allowed for the participation of 3 counties. Ramsey, Richland and Slope counties were selected.
- ND Game and Fish and ND Information Technology worked to develop a system to meet the criteria derived from the interim committee meetings.
- The electronic posting system was completed and went live on May 15.
- The system was available to resident landowners, tenants or authorized individuals through July 15.



Game and Fish

ELECTRONIC POSTING STUDY

ENERGY AND NATURAL RESOURCE COMMITTEE

- Pilot study landowner participation
 - 79 landowners
 - 260 tracts of land
 - 38,000 acres
- Pilot study map application usage
 - 1,597 clicked the PLOTS Guide Viewer (8/1 12/31)
 - 957 clicked the printable maps (8/1 12/31)
 - 2,090 downloads from Avenza (8/6 12/31)
 - 43,216 views from ArcGIS Explorer (8/6 12/31)

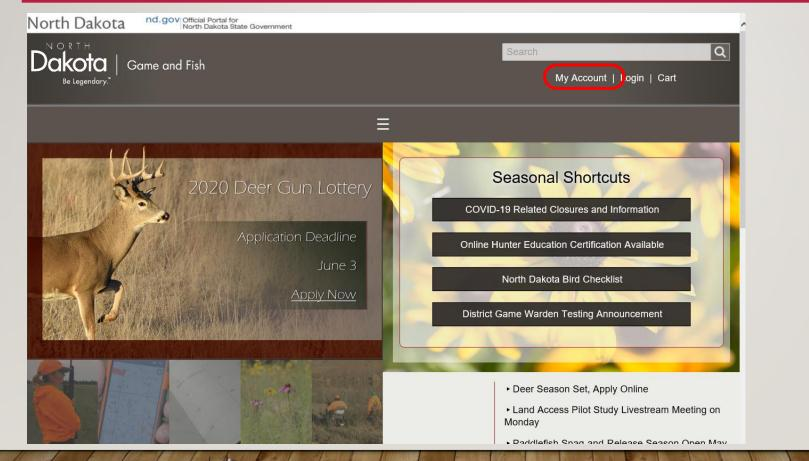


NORTH

- Accessed from the Game and Fish Department's online licensing system.
- Those new to the online licensing system can create a new profile.
- Search county tax parcels by ownership name, parcel id or section/township/range.
- Select from the search results the lands to associate with your profile.
- Make any "posting" designations and specify any contact or alternate contact information.



ENERGY AND NATURAL RESOURCE COMMITTEE



Dakota Be Legendary



164

ENERGY AND NATURAL RESOURCE COMMITTEE

P

North Dakota nd.gov Official Portal for North Dakota State Government		
Dakota Game and Fish		Search Q My Account) ogin Cart
	≡	
Customer Identification		
First Name:		
Last Name:		
Date of Birth (MMDDYYYY or MM/DI	D/YYYY)	
NORTH DAKOTA GAME AND FISH DEPARTMENT 100 N. Bismarck Expressway, Bismarck, ND 58501-5095 Phone: 701-328-6300 Email: ndgf@nd.gov	Connect F - <u>Facebook</u> O - <u>Instagram</u> Ywillion - <u>YouTube</u>	Resources - <u>Contact Us</u> - <u>Maps</u> - <u>News</u> - <u>Calendar</u>



	≡		
stomer Identification			
rst Name:			
ON			
st Name:			
DOE			
	YY or MM/DD/YYYY)		
Search Again Clear	ot found.		
including any variations of your name (e.g. E	Bob/Robert; Jim/James), or as it may	ation or purchase. Verify the information above i appear on your driver's license, and click Search Continue below to create a new account.	





ENERGY AND NATURAL RESOURCE COMMITTEE

Renew Watercraft Register New	Watercraft	Purchase Aqu	atic Nuisance Spec	ies Stickers			
doors Magazine							
o Current Subscription							
Purchase a New Subscription or Cale	ndar						
d Parcels							
ssociated Tax Parcels		_					
ssociated Tax Parcels	County	Parcel #	Sec-Twp-Rng	Legal Description	Acres	Public Access	Action
	County Slope	Parcel # 234567890	Sec-Twp-Rng 36-134-102	Legal Description E1/2 SECTION 36 134-102	Acres 320	Public Access Posted	Action Edit Remove
ax Bill Name							
ax Bill Name IGHORN LAND & CATTLE COMPANY	Slope	234567890	36-134-102	E1/2 SECTION 36 134-102	320	Posted	Edit Remove
ax Bill Name IGHORN LAND & CATTLE COMPANY IGHORN LAND & CATTLE COMPANY	Slope Slope	234567890 23456789999	36-134-102 36-134-102	E1/2 SECTION 36 134-102 W1/2 SECTION 36 134-102 ALL	320 320	Posted Posted	Edit <u>Remove</u> Edit <u>Remove</u>
ax Bill Name IGHORN LAND & CATTLE COMPANY IGHORN LAND & CATTLE COMPANY RONGHORN RANCH LLC	Slope Slope Slope	234567890 23456789999 111156789	36-134-102 36-134-102 12-133-102	E1/2 SECTION 36 134-102 W1/2 SECTION 36 134-102 ALL SW 1/4 12-133-102	320 320 160	Posted Posted Posted	Edit Remove Edit Remove Edit Remove

Dakota Game and Fish

Be Legendary."

S.

ENERGY AND NATURAL RESOURCE COMMITTEE

E.

North Dakota	nd.gov Official Portal for North Dakota State	Government						
Dakota Be Legendory."	Game and Fish					Search	My Account Logout	Q) Cart
НОМЕ	BUY AND APPLY	HUNTING	FISHING	BOATING	CONSERVATION	EDUCATION	RESOURCES	ABOUT
Enter Sea	rch Criteria							
County:	~							
Select One o Name on Ta Parcel ID#: Section:	of the Following: x Bill: Township:	Range:						
	arch							_
	Jorth D	AVOTA		Conne	ect	Reso	urces	
	GAME AND FISH D	EPARTMENT		F - Facebook		- <u>Contact Us</u> - <u>Maps</u>		
100 N. Bismarc	k Expressway, Bismarck, N	D 58501-5095		O - <u>Instagram</u>	1	- <u>News</u>		
Phone: 701-328 Email: ndgf@nd				You <mark>Tube</mark> - <u>YouTube</u>		- <u>Calendar</u>		



Dako

ENERGY AND NATURAL RESOURCE COMMITTEE

P

Name on Tax Bi	II: pronghorn ranch llc		or Parcel ID#:			
County: Slope	• •					
Return Searc	h					
Search Results	-					
eculonito						
Select all the tax p	parcels you own or are authorized to o	change the posting desi	gnation and click Cont	inue.		
Select all the tax p	arcels you own or are authorized to o	change the posting desi Parcel #	gnation and click Cont Sec-Twp-Rng	inue. Legal Description	Acres	Posting Statu
-			-		Acres	Posting State
-	Name	Parcel #	Sec-Twp-Rng	Legal Description		
-	Name PRONGHORN RANCH LLC	Parcel # 1111456789	Sec-Twp-Rng 12-133-102	Legal Description NW 1/4 12-133-102	160	Not Posted
-	Name PRONGHORN RANCH LLC PRONGHORN RANCH LLC	Parcel # 1111456789 111156789	Sec-Twp-Rng 12-133-102 12-133-102	Legal Description NW 1/4 12-133-102 SW 1/4 12-133-102	160 160	Not Posted Not Posted
-	Name PRONGHORN RANCH LLC PRONGHORN RANCH LLC PRONGHORN RANCH LLC	Parcel # 1111456789 111156789 1223456789	Sec-Twp-Rng 12-133-102 12-133-102 12-133-102 12-133-102	Legal Description NW 1/4 12-133-102 SW 1/4 12-133-102 SE 1/4 12-133-102	160 160 160	Not Posted Not Posted Not Posted

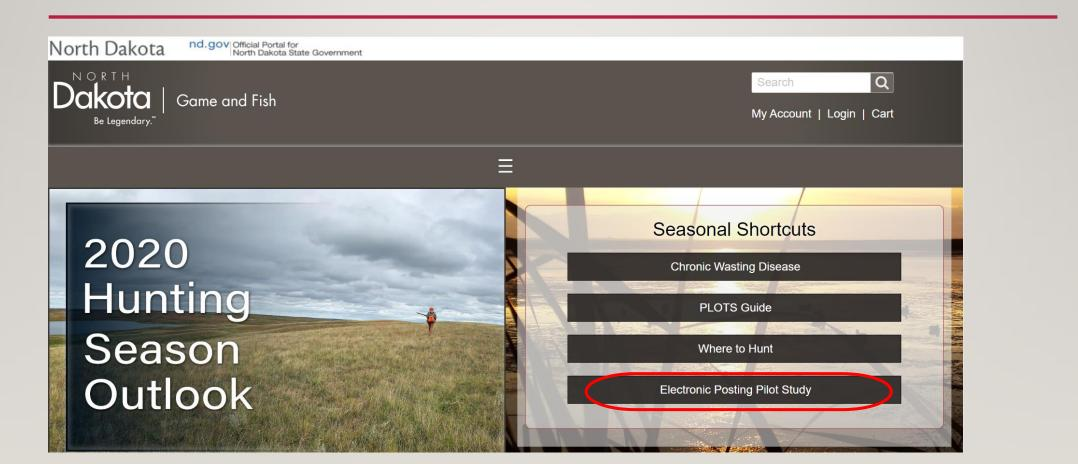
Continue



ENERGY AND NATURAL RESOURCE COMMITTEE

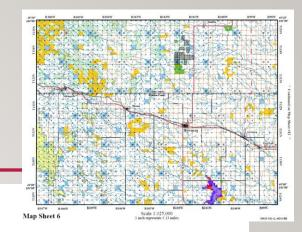
Land Parcel Status Details Changes made will apply to 2 land parcels in Slope County The posting status of the selected tax parcels will be changed to \bigcirc Not Posted O Posted Click Publish, to add additional contact information to the individual below: Name: JOHN DOE Phone Number: 7013286300 Publish Email: TEST@ND.GOV Publish 🗌 To provide alternate contact information, enter the information below: First Name: Last Name: Phone Number: Email: By submitting this information, I certify that I am authorized to do so. Any unauthorized posting of land parcels is prohibited by law. Submit Return











ENERGY AND NATURAL RESOURCE COMMITTEE

Map Resources

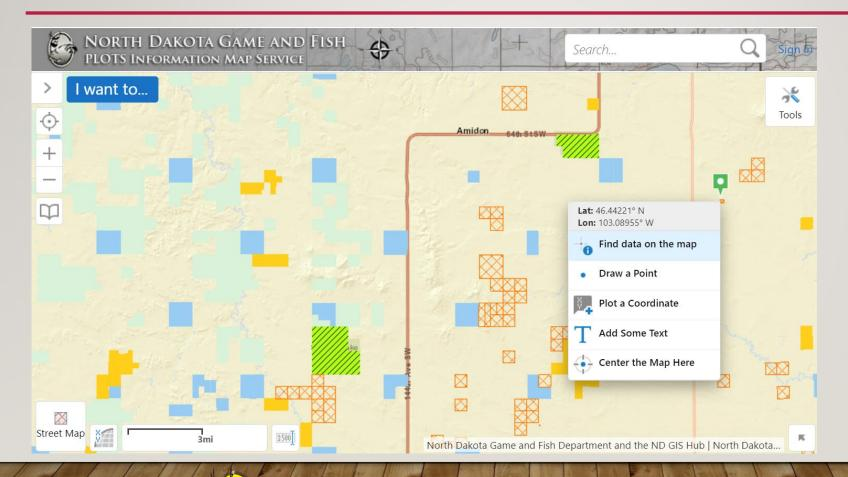
The printable map sheets and map resources below will temporarily include electronically posted lands from the 2019 Interim Natural Resources study.

If using a mobile app in the field where reception may be unavailable, consider using a GeoSpatial PDF viewer like Avenza. With this type of app, <u>pdf versions of the maps</u> may be downloaded to a smartphone prior to going into the field. These maps will work with a smartphone's GPS allowing the user to locate themself on the map.



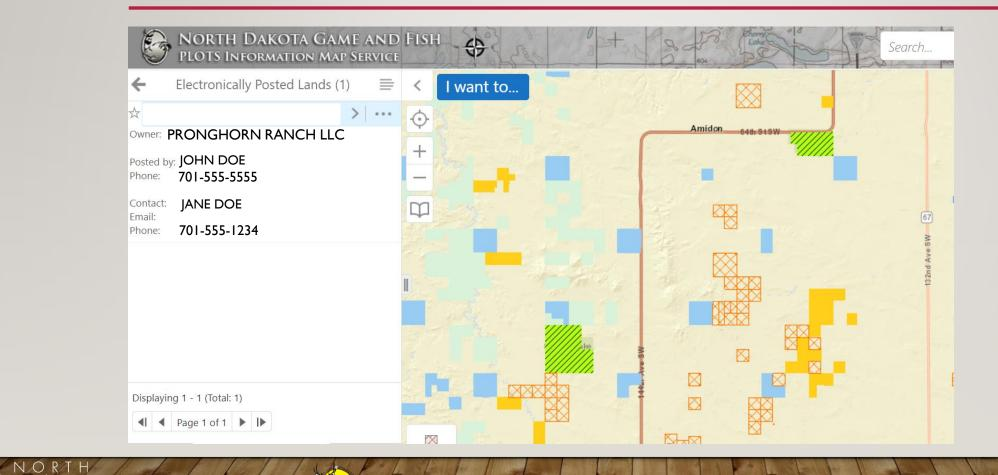
Dakota Game and Fish

Be Legendary





ENERGY AND NATURAL RESOURCE COMMITTEE





Dako

ELECTRONIC POSTING - QUESTIONS

ENERGY AND NATURAL RESOURCE COMMITTEE

Conclusion

- The system provided is simple to use and delivers a good user experience.
- The time it takes to post land is minimal.
- The tools, maps and applications available to hunters provide information to identify electronically posted lands and means to establish a valid point of contact.

